South Pakota 2017 PARK TO NO ES GUIDE TO SOUTH DAKOTA STATE PARKS AND RECREATION AREAS







Dennis Daugaard, Governor State of South Dakota

Kelly Hepler, Secretary South Dakota Game, Fish and Parks

Katie Ceroll, Director Division of Parks and Recreation

Brooke Smith, Park Times Editor South Dakota Game, Fish and Parks

Contact Information:

S.D. Division of Parks & Recreation 523 E. Capitol Avenue Pierre, SD 57501 605.773.3391 parkinfo@state.sd.us gfp.sd.gov

Photos in the *Park Times* provided by: South Dakota Departments of Tourism and Game, Fish and Parks.

Cover photo: Pollinator plot, Matt Gruenig. Over the last few years, Game, Fish and Parks has planted pollinator plots across the state. Once these plots are established, a variety of wildflowers and native grasses will provide food and habitat for numerous pollinators such as bees, butterflies and birds. Pollinators provide the essential task of transporting pollen between flowers, allowing plants to make seeds, grow fruits and reproduce. The South Dakota Game, Fish and Parks' mission is to provide sustainable outdoor recreational opportunities through responsible management of our state's parks, fisheries and wildlife by fostering partnerships, cultivating stewardship and safely connecting people with the outdoors.

General Information

3 | what's new

- 4 | reservation information
- 6 | accommodations and fees
- 8 | general guidelines

Parks and Accommodations

- 10 | northeast
- 16 | southeast
- 20 | central
- 24 | west
- 28 | cabins and lodges
- 30 | lakeside use areas
- 32 | marinas and resorts
- At the Parks
- 34 | activity grids
- 36 | year-round fun
- 38 | location map



Equal opportunity to participate in and benefit from programs of South Dakota Game, Fish and Parks is available to all individuals without regard to their race, color, national origin, sex, age or handicap. Complaints of discrimination should be sent to: SDGFP, 523 E Capitol Ave., Pierre, SD 57501-3182; or to the Office of Equal Opportunity, U.S. Department of Interior, Office of the Secretary, Washington, DC 20240. 62,350 copies of this publication were printed by Midstates Printing at a cost of \$0.18 each.





Angostura Recreation Area
2 camping cabins
Chief White Crane Recreation Area
Accessible floating fishing pier
Cow Creek Recreation Area
Comfort station, 8 campsites, camping cabin
Good Earth State Park
• Visitor center, 3 scenic overlook platforms,
entrance fee
Lake Poinsett Recreation Area
Comfort station, camping cabin
Lake Thompson Recreation Area
• 50 amp service to 97 campsites, hiking trail
Lake Vermillion Recreation Area
Floating fishing pier
Lewis and Clark Recreation Area
• Comfort station at marina, programming center,
camping cabin
Newton Hills State Park
Camping cabin, 3 campsites
North Point Recreation Area
Paved trail, storm siren
Oahe Downstream Recreation Area
Camping cabin
Oakwood Lakes State Park
Playground
Pickerel Lake Recreation Area
Camping cabin, 50 amp service to 19 campsites
Randall Creek Recreation Area
• 50 amp service to 30 campsites
Richmond Lake Recreation Area
• 50 amp service to 19 campsites
Roy Lake State Park
• 50 amp service to 35 campsites
Sandy Shore Recreation Area
Comfort station, 50 amp service to 12 campsites
Shadehill Recreation Area
Welcome center
Snake Creek Recreation Area
Welcome center
Swan Creek Recreation Area
• Grinder and table at the fish cleaning station

• Grinder and table at the fish cleaning station

RESERVATION INFORMATION

Reservation Guidelines

- Make reservations online at *campsd.com* or by calling 1.800.710.CAMP (2267).
- Campsites and facilities become available for reservation both online and through the call center at 7 a.m. CT, 90 days prior to arrival or one year prior to arrival at Custer State Park.
- When reserving a campsite or cabin, a three-night stay is required for holiday weekends (Memorial Day and Labor Day) except at Custer.
- Reservation call center is open yearround 24 hours a day, 7 days a week.
- Reservations can be made 24 hours a day once the reservations open at 7 a.m. CT the first day of the 90-day window.
- A campsite can only be occupied for 14 consecutive nights before the camper must leave the park for at least one night.

Payment and Fees

- Full payment is required by the purchaser at the time a reservation is made.
- A \$2 fee will be assessed to all phone reservations.
- A \$7.70 per site, non-refundable reservation fee applies to non-residents.
- Gift cards are accepted online, through the call center and at the parks. Gift cards can be combined with other payment methods.

Cancellations or Changes

- Changes in departure dates and full cancellations can be done online or through the call center. Cancellations to the beginning of a reservation are not allowed.
- Cancellation fees
 - » Campsite: One night fee
 - » Camping cabin: \$25 fee
 - » Lodge: 30 or more days in advance, \$25 fee; less than 30 days in advance, \$25 fee per night
 - » Picnic Shelter: \$5 fee

At the Park

- All campers are required to have a reservation before they set up on a site.
 - » **Campers with reservations:** If staff is not available, set up on your designated site and check in with staff as soon as possible.
 - » **Campers without reservations:** If staff is not available, make a reservation online or through the call center and then set up on the campsite you reserved.
- Cash, credit cards and gift cards are accepted at the park for payment of any state park fees, merchandise and services.

ACCESSIBLE SITES

Visitors reserving an ADA campsite or cabin should book their site as early as possible. A handicap permit number is required when making a reservation for an ADA campsite. Call 1.800.710.2267. Call center fees are waived.

Campsites

- Reservations at all parks except Custer open 90 days before arrival.
- Reservations for Custer State Park open one year in advance.
- Check-in/checkout time is 4 p.m., except at Custer where it is noon.

Same-day reservations

- Available at Center Lake Campground at Custer State Park and Yankton Campground at Lewis and Clark Recreation Area
- All open sites can be reserved beginning at 7 a.m. CT on the day of arrival.
- Campers are required to place their camping unit on, and to occupy their campsite by 10 p.m. on the first night of their reserved stay. If they fail to do so, they will be charged a cancellation fee and forfeit their reservation.

First-come, First-served

The following campgrounds are available on a first-come, first-served basis:

- Bear Butte State Park
- Burke Lake Recreation Area
- Little Moreau Recreation Area
- North Wheeler Recreation Area
- Okobojo Point Recreation Area
- Lake Louise Recreation Area (10 sites)

NOTE: All Lakeside Use Areas with camping are available on a first-come, first-served basis. See pages 30-31.

Cabins

• Reservable year-round 90 days prior

to arrival except at Custer State Park where reservations are taken one year in advance.

- Check-in time is 4 p.m.; checkout is noon (11 a.m. at Custer).
- Pets are not allowed inside the cabins, except for service animals.
- See page 28 for more information about cabins.
- Reservations must be made by midnight at least two days before arrival. A two-night stay is required.

Lodges

- Reservations can be made up to one year prior to arrival.
- Check-in time is 4 p.m.; checkout time is 11 a.m.
- Pets are not allowed inside the lodges, except for service animals.
- Reservations must be made by midnight two days prior to your arrival.

Large Group Campsites

- Custer State Park and Lewis and Clark Recreation Area accept group reservations one year prior to arrival.
- Payment is required, and cancellation fees apply once the reservation is made. Call 1.800.710.2267.

Picnic Shelters

- Reservable 90 days prior to arrival.
- Reservations secure use from 8 a.m.-11 p.m.
- Fort Sisseton and Pierson Ranch each feature a picnic shelter with a kitchenette.
- Reservations must be made by midnight two days before arrival.

ACCOMMODATIONS AND FEES

Fees collected by South Dakota's state parks play an important role in the system's daily operations. Park entrance licenses and camping fees comprise nearly half of the funding needed to operate the parks and to provide facilities and recreational opportunities for our guests.

Park Entrance Licenses

Fees required of visitors age 12 and older.

Annual Vehicle\$30
Second Vehicle Annual\$15*
Transferable\$65
Daily License \$4/person
or \$6/vehicle
Mickelson Trail Pass (per person)
\$4/day or \$15/year
*Owners of multiple vehicles can purchase additional
park entrance licenses for half price. Application form
and copy of vehicle registrations required. Apply
online at <i>gfp.sd.gov</i> or at a park.

CUSTER STATE PARK

Camping and daily entrance fees vary from other state parks and recreation areas. The annual entrance license is valid at Custer State Park. Custer State Park takes camping reservations up to one year in advance. For more information visit *custerstatepark.com*.

Temporary License (1-7 days)\$20/vehicle\$10/motorcycle

Camping Fees

French Creek Horse Camp...... \$30E Modern campgrounds \$21/25E Semi-modern campgrounds \$19 Camping cabin \$50 E - indicates electrical site

Accommodations

- Camping and lodging fees are required in addition to park entrance fees.
- Fees are subject to sales tax.
- Fees are per unit per night.
- Fees are required year-round.

 	 		\$45
		Cabins	

Picnic Shelters

Reservation Fee	\$20
Kitchenette Shelter	\$50
(located at Pierson Ranch and Fort Sisset	on)

Group Lodges

Prices are per night. Additional occupants \$10 each. See page 28.


Lake Thompson	\$240
Mina Lake	
Newton Hills	\$240
Oahe Downstream	\$125
Non-profit youth groups	\$40
Palisades	
Shadehill	\$185
Sheps Canyon	\$240

Equestrian Camps

Camps specifically for campers with horses. Includes trailer parking and corrals/hitching posts. "E" indicates some electrical sites available.

Bear Butte, Sica Hollow\$13 Lewis and Clark (E), Newton Hills (E), Oakwood Lakes, Pease Creek, Pelican Lake (E), Sheps Canyon, Union Grove (E)

- Non-electrical.....\$15
- Electrical\$19



Preferred Campgrounds

Most popular state campgrounds featuring restrooms with showers.

Angostura	Big Sioux
Chief White Crane	Farm Island
Hartford Beach	Lake Cochrane
Lake Herman	Lake Louise
Lake Poinsett	Lake Thompson
Lake Vermillion	Lewis and Clark
Mina Lake	Newton Hills
North Point	Oahe Downstream
Oakwood Lakes	Palisades
Pelican Lake	Pickerel Lake
Pierson Ranch	Randall Creek
Richmond Lake	Rocky Point
Roy Lake	Sandy Shore
Shadehill	Sheps Canyon
Snake Creek	Springfield
Walker's Point	West Bend

- Non-electrical \$15
- Electrical \$19
- Prime campsites \$21 Electrical sites found along the waterfront. Includes 37 sites at Chief White Crane and 101 sites at Lewis and Clark.

Eligible veterans who are physically disabled may apply for a lifetime pass for free entrance into state parks and half-priced campsites and camping cabins.

To apply for the pass, call 605.773.3391 or download the form at *gfp.sd.gov*.

When making reservations with the pass, the camping discount can only be applied by calling 1.800.710.2267. Call center fees are waived.

Modern Campgrounds

Feature restrooms with showers.

Buryanek	Clay County LUA*
Cow Creek	Fisher Grove
Fort Sisseton	Indian Creek
Okobojo Point	Pease Creek
Platte Creek	Swan Creek
Union Grove	West Pollock
West Whitlock	
Non-electrical	\$13
• Electrical	\$17

*Tent sites \$10/electrical sites \$18. Clay County is managed by Clay County Park Board.

Basic Campgrounds

Feature vault toilets. No showers.

Bear Butte	Sand Creek LUA
Burke Lake	S. Scalp Creek LUA
Lake Hiddenwood	South Shore LUA
Llewellyn Johns	Tabor LUA
North Wheeler	Walth Bay LUA
Amsden Dam LUA	Whetstone Bay LUA
East Whitlock LUA	White Swan LUA
Lake Carthage LUA	L

- Non-electrical \$11
- Electrical \$15

Reservations: campsd.com | 1.800.710.CAMP (2267)

GENERAL GUIDELINES

Camping

- Camping is permitted only in designated areas.
- Electrical hook-ups are available only to campers registered on an electrical site. Extension cords may not be run from one campsite to another.

Double-up Sites

- Double-up sites may not be available due to facility capability and infrastructure. All double-ups require park manager permission and are not allowed without prior consent.
- If two camper units share a site, each unit must pay the camping fee. The camper unit and any additional tents for a family (parents or grandparents and their unmarried minor children) are considered a single camping unit.

Vehicles

• Motor vehicles must stay on established roads and parking lots. Only licensed vehicles* may operate on park roads and a valid park entrance license must be affixed to the vehicle in designated fee areas.

*Unlicensed mopeds, scooters and golf carts may operate on park roads if they are equipped with safety equipment required by state law. A park entrance license is required.

CAMPING UNIT

A camping unit is any one hard-sided camper and/or one or more tents, if all occupants meet the definition of family (parents or grandparents and their unmarried minor children) or do not exceed six people.

Hours

- Between May 1 and Sept. 30, the parks close from 11 p.m. to 6 a.m. From Oct. 1 to April 30, they are closed from 9 p.m. to 6 a.m. Quiet hours are 11 p.m. to 6 a.m., year-round.
- Only registered campers and those involved in lawful fishing, boating, hunting, trapping or snowmobiling are allowed in the parks when the park is closed for the night.
- Daily entrance licenses expire at 11 p.m. on the day they are issued, or, if issued to registered campers, at 4 p.m. the following day. At Custer, the 7-day temporary license expires at 6 p.m. on the seventh day.
- Campsites must be re-registered or vacated by 4 p.m., except at Custer where re-registration is required before noon.
- Checkout time for camping cabins is noon. Checkout time for camping cabins at Custer is 11 a.m. Checkout time for lodges is 11 a.m.

Fires and Fireworks

- Campfires are allowed only at designated campsites and in approved fireplaces, stoves or grills.
- Collecting firewood is prohibited.
- No out-of-state firewood is allowed in state parks and recreation areas due to the threat of bug infestations.
- All types of fireworks are prohibited on state-managed lands.

These are commonly used park guidelines. Please see Articles 41:01 to 41:13 of the South Dakota Administrative Rules for complete information on these and all South Dakota state park rules. *rules.sd.gov*

Animals

• Pets must be on a leash no longer than 10 feet. Animals (except service animals) are not allowed on designated swimming beaches or in any park buildings (including camping cabins, lodges and comfort stations). Owners must clean up after their pets. Please do not leave pets unattended.

• Horses can damage native vegetation and their behavior around others can be unpredictable. Please keep horses on designated bridle trails or in the parks' designated equestrian areas.



RIVER Programmatic Agreement

rving Our Cultural R

Respect the Past. Never Remove Artifacts.

Native American cultures near the river still hold important cultural and spiritual ceremonies which represent this interconnected universe. These ceremonies provide a link to the remnants of the past.

Artifacts must not be disturbed and should be protected by all of us. Everyone can help protect valuable resources by leaving sites alone and notifying law enforcement if they see anyone collecting items or digging.

Preserve our cultural resources. Call 1-866-NOSWIPE (667-9473) to report uncovered artifacts or vandalism.

NORTHEAST

Lake Herman State Park

	Sel.	19	110			Sec.	34	Ser.			Bill .	12	100	Ballin		1996	and a	-
	Big Stone Island	Fisher Grove*	Fort Sisseton*	Hartford Beach*	Lake Cochrane*	Lake Herman*	Lake Louise*	Lake Poinsett*	Lake Thompson*	Mina Lake*	Oakwood Lakes*	Pelican Lake*	Pickerel Lake*	Richmond Lake*	Roy Lake*	Sandy Shore*	Sica Hollow*	Walker's Point*
Entrance fee		•	•	•		•	•	•	•	•	•	•	•	•	•	•	•	•
Total campsites		22	14	87	30	72	40	114	103	38	145	82	75	24	100	17	8	43
Electrical sites		22	10	87	30	69	30	108	97	38	133	82	67	24	87	15		42
Accessible sites		1		3	1	2	1	2	1	1	2	1	1	1	1	1		1
Tent-only sites			4			3	4	6	6		6		4		13	2		1
Showers		•	•		•	•	•	•	•	•		•		•		•		
Dump station		•		•	•	•	•	•	•	•	•	•	•	•	•			•
Horse camp sites											6	6E					8	
Total cabins			3	4	1	2	2	3	5	1	6	2	6	1	3			2
Accessible cabins			1	1	1	1	2	1	4	1		1		1				2
Lodge									•	•								
Resort																		
Playground		•		•		•	•	•	•	•	•	•		•	•	•		
Swimming beach				•	•	•	•	•	•	•	•	•	•	•	•	•		
Hiking trail		•		•		•	•	•	•	•	•	•	•	•				
Horse trail											•	•		•			•	
X-Country ski trail						•					•	•		•				
Warming shelter		•		•										•				
Picnic shelters		1	1	1	1	2	3	2		1	5	1	1	2	2	1		
Historical sites	•		•	•		•					•				•		•	
Fishing		•	•	•		•	•	•	•	•	•	•	•	•	•	•		•
Fishing dock				•		•				•	•	•	•	•				
Fish cleaning station				٠			•	•	•				•		•			•
Boating/ramps			•	•		•	•	•	•	•	•	•	•	•	•	•		•
Visitor center			•			•		•										
Concessions		•																
*Indicates parks on	the r	esei	rvatio	on sy	sten	n. 🔍	Tan	num	ber o	or do	ot ind	licate	es a	cces	sible	faci	lities	3.

Indicates parks on the reservation system.

 Tan number or dot indicates accessible facilities.

NORTHEAST

Big Stone Island Nature Area GPS 45.347232, -96.487953 4 miles N of Big Stone City off SD 15 On Big Stone Lake 605.432.6374

Fisher Grove State Park GPS 44.883461, -98.356702 7 miles E of Redfield off US 212 17290 Fishers Lane Frankfort, SD 605.472.1336 Fort Sisseton Historic State Park GPS 45.659398, -97.528266 10 miles SW of Lake City off SD 10 11907 434th Avenue Lake City, SD 605.448.5474

Hartford Beach State Park

GPS 45.402196, -96.673074 15 miles N of Milbank off SD 15 13672 Hartford Beach Road Corona, SD 605.432.6374

Fort Sisseton Harvest Fest

Lake Cochrane Recreation Area

GPS 44.714191, -96.478932 10 miles E of Clear Lake off SD 22 3454 Edgewater Drive, Gary, SD 605.882.5200

Lake Herman State Park

GPS 43.992877, -97.160426 2 miles W of Madison off SD 34 23409 State Park Drive Madison, SD 605.256.5003

Lake Louise Recreation Area

GPS 44.620546, -99.140553 14 miles NW of Miller off US 14 35250 191st Street, Miller, SD 605.853.2533

Lake Poinsett Recreation Area

GPS 44.534182, -97.083956 14 miles NE of Arlington off US 81 45617 S. Poinsett Drive Arlington, SD 605.983.5085

Lake Thompson

Recreation Area

GPS 44.323468, -97.434631 6 miles SW of Lake Preston off US 14 21176 Flood Club Road Lake Preston, SD 605.847.4893

Mina Lake Recreation Area

GPS 45.444641, -98.740935 11 miles W of Aberdeen and 1 mile N off US 12 402 Park Avenue, Mina, SD 605.626.3488

FORT SISSETON RENTALS

The unique history, brick buildings and spacious grounds of Fort Sisseton make the park a great place to hold events of every occasion and size, from meetings to reunions to weddings.

RENTAL FACILITIES

South Barracks

- \$300 per weekend
- Catering kitchen, tables and chairs for 400, restrooms

Event Tent

- \$300 per weekend
- Forty feet wide and variable lengths of 40, 60, 80 and 100 feet
- Off-site tent rental: \$1,000 plus \$2 per mile

Kitchenette Shelter

- \$50 per day
- Running water, sink, refrigerator/freezer, stove/ oven, serving window

Outdoor wedding setup fee: \$125

All visitors must have a valid park entrance license. For more information, call 605.448.5474. Many fees for group rentals are required to be paid in advance.

NORTHEAST

Oakwood Lakes State Park

GPS 44.449752, -96.981981 10 miles NW of Volga off US 14 20247 Oakwood Drive Bruce, SD 605.627.5441

Pelican Lake <u>Recreation Area</u> GPS 44.852222, -97.208448 9 miles SW of Watertown off US 212 17450 450th Avenue Watertown, SD 605.882.5200 Pickerel Lake Recreation Area GPS 45.485551, -97.248138 10 miles N of Waubay off US 12 12980 446th Avenue Grenville, SD 605.486.4753

Richmond Lake Recreation Area GPS 45.532989, -98.619005 10 miles NW of Aberdeen off US 281 37908 Youth Camp Road Aberdeen, SD 605.626.3488



Roy Lake State Park

GPS 45.709686, -97.448803 3 miles SW of Lake City off SD 10 11545 Northside Drive Lake City, SD 605.448.5701


Sandy Shore <u>Recreation Area</u> GPS 44.893843, -97.240953 5 miles W of Watertown off US 212 1100 South Lake Drive Watertown, SD 605.882.5200

Sica Hollow State Park

GPS 45.7421, -97.242668 15 miles NW of Sisseton off SD 10 44950 Park Road Sisseton, SD 605.448.5701

Walker's Point Recreation Area


GPS 43.956805, -97.028614 9 miles SE of Madison off SD 19 6431 Walker's Point Drive Wentworth, SD 605.256.5003



Carl States of States		·	11 - Carlos		- 32-		-	Sec. 2	144	20.7	1000	24	i i i e	-
	Adams Homestead	Beaver Creek	Big Sioux*	Chief White Crane*	Good Earth	Lake Alvin	Lake Vermillion*	Lewis & Clark*	Newton Hills*	Palisades*	Pierson Ranch*	Spirit Mound	Springfield*	Union Grove*
Entrance fee			•	•		•	•	•	•	•			•	•
Total campsites			49	146			94	418	136	34	67		21	25
Electrical sites			43	144			90	417	128	22	67		20	17
Accessible sites			1	2			2	4	2	1	1			
Tent-only sites			6	2			4	1	8	12				4
Showers				•				•	•	•	•		•	•
Dump station			•	•			•	•	•				•	•
Horse camp sites								8E	10E					4E
Total cabins			3	10			7	19	9	6	2		2	
Accessible cabins			2	1			5	1	2	2	1			
Lodge										•				
Resort								•						
Playground			•	•		•	•	•	•	•	•		•	•
Swimming beach						•	•	•	•					
Hiking trail		•		•	•	•	•	•	•	•		•	•	•
Horse trail			•					•	•					•
X-Country ski trail									•					•
Warming shelter			•						•					
Picnic shelters	1	2	1	1		1	1	8	6	1	4		1	2
Historical sites	•	•			•					•		•		
Fishing				•		•		•		•				
Fishing dock						•								
Fish cleaning station														
Boating/ramps				•		٠	•	•	•				•	
Visitor center								•						
Concessions								•						
Wi-Fi (fee)														
*Indicates parks on the res Tan number or dot indication					ities.									

Information: gfp.sd.gov | 605.773.3391

1 vat



SOUTHEAST

Adams Homestead and Nature Preserve GPS 42.539047, -96.528179 2 miles SW of McCook Lake, Exit 4 off I-29 272 Westshore Drive McCook Lake, SD 605.232.0873

Beaver Creek Nature Area

GPS 43.558173, -96.541611 5 miles SE Brandon off I-90, Exit 406 48351 264th Street Valley Springs, SD 605.594.3824

Big Sioux Recreation Area

GPS 43.573046, -96.594378 4 miles S Brandon off I-90, Exit 406 410 West Park Street Brandon, SD 605.582.7243

Chief White Crane

Recreation Area

GPS 42.851248, -97.460067 5 miles W of Yankton off SD 52 31323 Toe Road Yankton, SD 605.668.2985

Good Earth State Park at Blood Run

GPS 43.475595, -96.5942 From Sioux Falls-I29/Exit 73, 10 miles E, 2 N, 1 E off 85th Street 26924 480th Avenue Sioux Falls, SD 605.987-2263

Lake Alvin Recreation Area

GPS 43.442205, -96.609119 4 miles E, 1 N Harrisburg off Co. 135 27225 480th Avenue Harrisburg, SD 605.987.2263

Lake Vermillion Recreation Area

GPS 43.594764, -97.185172 5 miles S of I-90 at Montrose, Exit 374 26140 451st Avenue Canistota, SD 605.296.3643

Lewis and Clark Recreation Area

GPS 42.867722, -97.521526 6 miles W of Yankton off SD 52 43349 SD Highway 52 Yankton, SD 605.668.2985

Newton Hills State Park

GPS 43.219041, -96.570193 6 miles S of Canton off Co. 135 28767 482nd Avenue Canton, SD 605.987.2263

Palisades State Park

GPS 43.687644, -96.517166 7 miles N, 1 W of I-90, Exit 410 25495 485th Avenue Garretson, SD 605.594.3824

Pierson Ranch Recreation Area

GPS 42.873642, -97.482167 4 miles W of Yankton off SD 52 31144 Toe Road Yankton, SD 605.668.2985

Spirit Mound Historic Prairie GPS 42.867607, -96.954431 5 miles N of Vermillion off SD 19


31148 SD Highway 19 Vermillion, SD 605.987.2263

Springfield Recreation Area

GPS 42.855881, -97.884586 1 mile E of Springfield off SD 37 1412 Boat Basin Drive Springfield, SD 605.668.2985

Union Grove State Park GPS 42.920242, -96.785321 11 miles S of Beresford off I-29 30828 471st Avenue Beresford, SD 605.987.2263

Palisades State Park



				-					_					~>		-					
Burke Lake	Buryanek*	Cow Creek*	Farm Island*	Indian Creek*	LaFramboise	Lake Hiddenwood*	Little Moreau	North Point*	North Wheeler	Oahe Downstream*	Okobojo Point	Pease Creek*	Platte Creek*	Randall Creek*	Revheim Bay	Snake Creek*	Spring Creek	Swan Creek*	West Bend*	West Pollock*	West Whitlock*
	•	•	•	•		•	•		•	•	•	•	•		•	•	•	•	•	•	•
15	44	47	90	123		13	5	115	27	205	18	28	36	132		115		26	119	29	105
	41	38	90	120		13		115	25	205		23	36	132		111		23	108	29	101
	1		2	1				2		3		1	1	3		2		1	1		1
				3																	4
			•										•								
	•	•	•	•						•		•	•			•		•	•		•
												5									
	3	4	4	2				7		8				4		10			4		2
	2		2	2				3		4				2		4			2		2
																	•				
	•		•	•		•				•		•	•		•	•			•	•	•
			•			•		•		•			•		•	•					•
			•		•																
												•									
			•		•					•											
			•																		
2	1	1	4	2	1	1	1	1		5	6	1	1	2	4	1			2		1
			•		•					•				•		•			•		
•	•	•	•	•	•	•	•	•	•	•	•	•	•	•	•	•	•	•	•	•	•
•		•	•	•	•			•	•			•	•	•		•		•	•	•	
•		•	•	•	•		•	•	•	•	•	•	•	•		•	•	•	•	•	•
			•	-			-		-		-					-	-				
				•						•						•	•				
			•																		•
cates	park	s on	the r	eserva	ation	syste	em. (Tan	num	ber o	r dot	indica	ates a	acces	sible	facilit	ies.				
					-															_	_

T Sale

1 Non

CENTRAL

Burke Lake Recreation Area GPS 43.183192, -99.260023 2 miles E of Burke off US 18 29145 Burke Lake Road Burke, SD 605.337.2587

Buryanek Recreation Area

GPS 43.415231, -99.173167 20 miles NW of Platte off SD 44 27450 Buryanek Road Burke, SD 605.337.2587

Cow Creek Recreation Area

GPS 44.555684, -100.476183 15 miles NW of Pierre off SD 1804 28229 Cow Creek Road Pierre, SD 605.223.7722

Farm Island Recreation Area GPS 44.345921, -100.279951 4 miles E of Pierre off SD 34 1301 Farm Island Road Pierre, SD 605.773.2885

Indian Creek Recreation Area

GPS 45.522136, -100.386823 2 miles SE of Mobridge off US 12 12905 288th Avenue Mobridge, SD 605.845.7112



LaFramboise Island Nature Area

GPS 44.361157, -100.362424 SW side of city of Pierre 605.773-7885

Lake Hiddenwood Recreation Area

GPS 45.549856, -99.985001 5 miles NE of Selby off US 12/83 605.765.9410

Little Moreau Recreation Area

GPS 45.349193, -101.084477 6 miles S of Timber Lake off SD 20 605.374.5114

North Point Recreation Area

GPS 43.083063, -98.550327 1 mile NW of Pickstown off US 281 38180 297th Street Lake Andes, SD 605.487.7046

North Wheeler

Recreation Area

GPS 43.171927, -98.825552 16 miles S of Platte off SD 1804 605.487.7046

Oahe Downstream Recreation Area

GPS 44.436944, -100.399782 5 miles N of Fort Pierre off SD 1806 20439 Marina Loop Road Fort Pierre, SD 605.223.7722

Okobojo Point Recreation Area

GPS 44.57596, -100.495471 17 miles NW of Pierre off SD 1804 19425 Okobojo Point Drive Fort Pierre, SD 605.223.7722

Pease Creek

Recreation Area

GPS 43.140208, -98.731855 9 miles S of Geddes off SD 1804 37270 293rd Street Geddes, SD 605.487.7046

Platte Creek

Recreation Area

GPS 43.298531, -98.997651 14 miles SW of Platte off SD 44 35910 282nd Street Platte, SD 605.337.2587

Randall Creek

Recreation Area

GPS 43.051021, -98.555139 1 mile W of Pickstown off US 281 136 Randall Creek Road Pickstown, SD 605.487.7046

Revheim Bay Recreation Area GPS 45.522779, -100.407402 1 mile SE of Mobridge off US 12 605.845.7112

Snake Creek Recreation Area

GPS 43.389979, -99.119491 14 miles W of Platte off SD 44 35316 SD Highway 44 Platte, SD 605.337.2587

Spring Creek Recreation Area

GPS 44.547605, -100.5 15 miles NW of Pierre off SD 1804 605.223.7722

Swan Creek Recreation Area

GPS 45.319177, -100.258285 9 miles W of Akaska off US 83 605.765.9410

West Bend Recreation Area

GPS 44.170744, -99.721021 35 miles SE of Pierre off SD 34 22154 West Bend Road Harrold, SD 605.773.2885

West Pollock

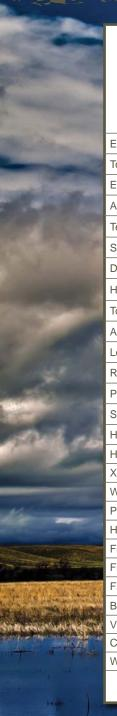
Recreation Area

GPS 45.884313, -100.335647 3 miles SW of Pollock off SD 1804 605.845.7112

West Whitlock


Recreation Area

GPS 45.048093, -100.26607 18 miles W of Gettysburg off US 212 16157 West Whitlock Road Suite A Gettysburg, SD 605.765.9410



	Angostura*	Bear Butte	Custer*	Llewellyn Johns*	Mickelson Trail	Rocky Point*	Roughlock Falls	Shadehill*	Sheps Canyon*
Entrance fee	•	•	•	•	•	•		•	•
Total campsites	166	19	341	10		63		56	33
Electrical sites	160	1	253	10		57		56	22
Accessible sites	7		5			3		3	1
Tent-only sites			59						
Showers	•					•		•	•
Dump station	•		•			•		•	•
Horse camp sites		4	29E						11
Total cabins	12		50			2		7	
Accessible cabins	6		3			2		7	
_odge								•	
Resort	•		•						
Playground	•		•			•		•	
Swimming beach	•		•			•		•	
Hiking trail		•	•				•		•
Horse trail		•	•		•				•
K-Country ski trail					•				
Narming shelter					•				
Picnic shelters	3	1	3	1	14	3		1	
Historical sites		•	•		•			•	
Fishing	•	•	•			•	•	٠	•
Fishing dock		•							
Fish cleaning station								٠	
Boating/ramps	•	•	•					٠	•
/isitor center									
Concessions	•		•						
NiFi									•
*Indicates pa Tan number c								s.	

and the second s



WEST

Angostura Recreation Area GPS North Entrance: 43.345873, -103.422019 GPS South Entrance: 43.292345, -103.381737 Off US 18/385, 10 SE of Hot Springs 13157 N. Angostura Road Hot Springs, SD

Bear Butte State Park

605.745.6996

GPS 44.468176, -103.420865 6 miles NE of Sturgis off SD 79 20250 Highway 79 Sturgis, SD 605.347.5240

Custer State Park GPS Peter Norbeck Outdoor Education Center: 43.76577, -103.38428 5 miles E of Custer off US 16A 13329 US Highway 16A, Custer, SD 605.255.4515 custerstatepark.com

<u>George S. Mickelson Trail</u> GPS Trailheads Deadwood: 44.371184, -103.728086 Hill City: 43.927778, -103.573983 Custer: 43.765414, -103.597955 Edgemont: 43.298250, -103.824724 In the Black Hills, runs from Edgemont to Deadwood 605.584.3896 mickelsontrail.com

Llewellyn Johns Recreation Area

GPS 45.775402, -102.177418 12 miles S of Lemmon off SD 73 605.374.5114

Rocky Point Recreation Area

GPS 44.709229, -103.712532 8 miles E Belle Fourche off SD 212 18513 Fisherman's Road Belle Fourche, SD 605.641.0023

Roughlock Falls

Nature Area

GPS 44.349956, -103.944322 1 mile W from the Scenic Byway at Savoy on FDR 222 in Spearfish Canyon 605.584.3896

Shadehill Recreation Area

GPS 45.761143, -102.218494 14 miles S of Lemmon off SD 73 19150 Summerville Road Shadehill, SD 605.374.5114

Sheps Canyon Recreation Area

GPS 43.3255, -103.44579 6 miles S of Hot Springs on SD 71, 5 miles E on Sheps Canyon Road 28150 S Boat Ramp Road Hot Springs, SD 605.745.6996



OUTDOOR UNIVERSITY

fishing + kayaking + archery + outdoor cooking + fish touch tank + more

for the whole family

JULY 8 | RAPID CITY

10 a.m. - 3 p.m. MDT **Outdoor Campus-West**

AUGUST 5 | SIOUX FALLS

9 a.m.-4 p.m. CDT **Outdoor Campus East**

Reservations: campsd.com | 1.800.710.CAMP (2267)

OUTH DAKOTA

Game, Fish & Parks

GFP.SD.GO

CABINS AND LODGES

These one-room, log-style cabins are found in parks and recreation areas throughout the state and are available to rent year-round. Each cabin has heating, air conditioning and electricity. Furnishings include a set of bunk beds, a double bed, a table and benches. A porch provides a pleasant place to relax and enjoy the scenery. Cabin fees are subject to sales tax.

Camping	cabin	\$40
---------	-------	------

Prime cabin	\$45
(Lewis and Clark, Chief White Crane and Pierson Rat	nch)

Cabin at Custer State Park \$50

Cabin campsite\$17-19 Campsite is adjacent to the cabin and can only be rented by the party renting that cabin. Not available at all parks. Contact the park.

ABOUT CABINS

- Cabins sleep up to 4 or 5 people.
- Linens are not included.
- Check-in time is 4 p.m.
- Checkout time is noon, 11 a.m. at Custer State Park.
- Please, no smoking.
- Pets (except service animals) are not permitted in the cabins.
- No cooking in the cabing

Group Lodges

Seven state park areas offer accessible lodges. They are great for gatherings like family reunions and hunting trips and offer the comforts of home in an outdoor setting any time of the year. Lodges can be reserved up to one year in advance. Lodge fees are subject to sales tax.

Lodges

Prices per night. Additional occupants \$10 each. Additional campsites adjacent to the lodge may be available for the regular per-site camping fees.

Lake Thompson	\$240
Mina Lake (three bedrooms, up to 8 people)	\$185
Newton Hills (four bedrooms, up to 12 people)	\$24 0
Oahe Downstream Non-profit youth groups (set up for large gatherings, no bedrooms)	
Palisades	\$240
(four bedrooms, up to 12 people)	
Event shelter	\$50
Shadehill (two bedrooms, up to 8 people)	\$185
Sheps Canyon (four bedrooms, up to 12 people)	\$240
Bunkhouse	\$40
Lodge campsite\$	17-19

ABOUT LODGES

- Linens are not included.
- Furnishings are provided.
- Check-in time is 4 p.m.
- Checkout time is 11 a.m.
- Please, no smoking.
- Pets (except service animals) are not permitted in the lodges.

THE RELEASE

Oahe Downstream Recreation Area

monthin finance

THTTLL

LAKESIDE USE AREAS

Basic boat launch and day-use services are provided at more than 65 lakeside use areas throughout South Dakota. Facilities and services vary from area to area. Camping is permitted at some lakeside use areas.

(C) Basic camping fee (see page7) required. All sites first-come, first-served.

(L) State park entrance license required.

Northeast

Amsden Dam (C) 605.626.3488 6 E, 5.5 S, 1 E, 1 N of Groton off US 12 **Bullhead** 605.448.5701 4 W, 1/2 S Lake City off SD 10 Clear Lake 605.448.5701 4 E, 1/2 W Lake City off SD 10 **Enemy Swim** 605.882.5200 2 E, 6 N Waubay off US 12 Four Mile 605.448.5701 4 W, 1/2 S Lake City James River 1 605.626.3488 16 N, 2 W Huron off SD 37 **James River 2** 605.626.3488 16 N, 1 W Huron off SD 37 Johnson's Point 605.256.5003 3 SE Madison off SD 34 Lake Byron North 605.626.3488 12 N, 3 E, 2 N Huron off SD 37 Lake Byron Northwest 605.626.3488 15 NE Huron off SD 37 Lake Carthage (C) 605.256.5003 1/2 NE Carthage Lake Faulkton 605.626.3488 2 W, 1/2 S Faulkton off US 212 Lake Hendricks 605.627.5441 7 E, 3 N White

Lake Henry 4 S, 3 E DeSmet	605.847.4893
Lake Oliver	605.882.5200
5 S, 1 W Gary Lake Thompson 4 S, 3 E DeSmet	605.847.4893
Mina East 15 E, 1/2 N Ipswich	605.626.3488
Mina West 13 E Ipswich	605.626.3488
NW Pelican 4 W, 2 S Watertown off US 2	605.882.5200
Rearing Ponds 3 N Big Stone City off SD 1	605.882.5200
Richmond Boat Ramp 4 W, 6 N Aberdeen	605.626.3488
Rose Hill 10 E, 12.5 S Miller off US 14	605.626.3488
South Blue Dog 1 NE Waubay off US 12	605.882.5200
Spink County Dam 5 E, 3 N, 1/2 E Hitchcock	605.626.3488
Thompson's Point 4 W, 3 S Watertown	605.882.5200
Twin Lakes 6 S, 3 W, 1 S Woonsocket off	605.256.5003 E SD 34
Southeast	
Lake Vermillion South 5 E, 1 S Canistota	605.296.3643
Wall Lake 7 W, 1 S, 1/2 W Sioux Falls of	605.594.3824 off SD 42
Clay County (C) 3 miles SW of Vermillion of	605.624.5571 f SD 50
Sand Creek (C) 1 N, 3 E Springfield off SD	605.668.2985
Tabor (C) 6 S Tabor off SD 52	605.668.2985

Central

Antelope Creek 605.773.2885 1 S, 11 E Ft. Pierre off SD 1806 Bob's Landing (L) 605.765.9410 17 W of Gettysburg off US 212 **Bowdle Beach** 605.845.7112 10 NW Akaska Bush's Landing (L) 605.765.9410 43 N, 3 W Pierre off SD 1804 **Cedar Shore** 605.337.2587 3 NE Oacoma off Loop 90 **Chantier Creek** 605.223.7722 15 NW Oahe Dam off SD 1806 605.773.2885 DeGrev 19 E, 1 S Pierre Dodge Draw 605.765.9410 11 N, 9 W Jct. US 212 and US 83 Dude Ranch 605.337.2587 near Oacoma, Exit 260 off I-90 East Shore (L) 605.223.7722 7 N Pierre off SD 1804 East Whitlock (C, L) 605.765.9410 12 W, 3 N Gettysburg off US 212 Elm Creek 605.337.2587 18 S Chamberlain off SD 50 Fort George 605.773.2885 15 E Pierre off SD 34 Foster Bay 605.223.7722 26 N Jct. US 14 and SD 63 Joe Creek 605.773.2885 23 E, 8 S, 3 E, 1/2 S Pierre off SD 34 Joe Day Bay 605.487.7046 7 W, 2 N of Ft. Randall Dam off US 281 Le Beau 605.765.9410 4 S, 7 W Akaska Little Bend (L) 605.765.9410 40 N, 13 W Pierre off SD 1804 Minneconjou 605.223.7722 40 NW Pierre Oahe Dam off 1806 North Bend 605.773.2885 15 S, 1 E, 2 S, 2 E, 4 S Harrold

Peoria Flats 605.223.7722 14 NW Pierre off SD 1804 Shaw Creek 605.765.9410 7 S Pollock off SD 1804 South Scalp Creek (C) 605.487.7046 9 E. 5 N Fairfax off US 18 605.487.7046 South Shore (C, L) S end of Ft. Randall Dam off US 281 South Wheeler 605.487.7046 9 NE Bonesteel off US 18 Spillway (Ft. Randall) (L) 605.487.7046 1 SW Pickstown off US 281 Sutton Bay 605.765.9410 46 N, 4 W Pierre off SD 1804 Thomas Bay 605.765.9410 12 SW Selby off SD 1804 Walth Bay (L) (C) 605.765.9410 15 SW Selby off SD 1804 West Bridge 605.337.2587 15 W Platte West Shore (L) 605.223.7722 W end of Oahe Dam off SD 1806 Whetstone Bay (L) (C) 605.487.7046 10 N Bonesteel off US 1806 White Swan (C) 605.487.7046 8 SW Lake Andes off SD 1804

West

605.745.6996 Bailev 16 S, 7 E, 2 N Hot Springs off SD 71 Bear Butte Lake 605.347.5240 6 NE Sturgis off SD 79 **Chevenne River** 605.745.6996 8 miles S of Hot Springs on SD 71 Hugh Glass 605.374.5114 14 S Lemmon off SD 73 Newell Lake 605.584.3896 8 N, 2 E Newell off SD 79 Sheps Canyon 605.745.6996 6 miles S of Hot Springs, 5 miles E on Sheps Canyon Rd.

MARINAS AND RESORTS

Angostura Recreation Area (near Hot Springs)

Angostura Marina and Resort

605.745.6665

Marina; beachside restaurant; modern cabins; convenience store; floating fuel dock; bait

Cedar Shore Lakeside Use Area (near Oacoma)

Cedar Shore Resort, Marina and RV Park

605.734.6376 | cedarshore.com

Hotel; convention center; restaurant and lounge; marina; floating fuel dock; bait shop; campground

Custer State Park (near Custer)

Custer State Park Resort

888.875.0001 | custerresorts.com

Features a variety of accommodations in four resorts – Blue Bell Lodge, Legion Lake Lodge, the State Game Lodge and Sylvan Lake Lodge; Cabins and rooms; convenience stores; restaurants; recreation/equipment rentals; wildlife tours; trail rides. See the *2017 Tatanka*, the guide to Custer State Park for more information.

Indian Creek Recreation Area (near Mobridge)

Bridge City Marina and Resort

605.845.9129 | *bridgecitymarina.com* Marina; modern cabins; convenience store; fuel; bait

Lewis and Clark Recreation Area (near Yankton)

Lewis and Clark Marina 605.665.3111 Lewis and Clark Resort 605.665.2680

lewisandclarkpark.com

Marina: Marina; floating fuel dock; slip and boat rentals; boat service; restaurant; convenience store. **Resort:** Lodge; motel rooms; modern two- and three-bedroom cabins; outdoor swimming pool; basketball court; two large picnic shelters

North Point Recreation Area (near Pickstown)

Fort Randall Marina

605.487.7272 Marina; convenience store; floating fuel dock Marinas and resorts are privately operated under agreement with South Dakota Game, Fish and Parks. Contact the establishments for more information.

Oahe Downstream Recreation Area (near Pierre)

Oahe Marina and Resort

605.223.2627 | *oahemarina.com* Modern cabins; restaurant; convenience store; fuel; bait; rental and courtesy docks

Snake Creek Recreation Area (near Platte)

Dock 44 Marina

605.337.3005 | *dock44.com* Marina; cabin rentals; restaurant; bait; convenience store; floating fuel dock

Spring Creek Recreation Area (north of Pierre)

Spring Creek Resort

605.224.8336 | springcreekventure.com


Marina; modern cabins; motel; restaurant; convenience store; bait; floating fuel dock; courtesy dock

Roy Lake State Park (near Lake City)

Roy Lake Resort

605.448.5498 | roylakeresort.com

Modern cabins and lodge-style accommodations; cafe; bait and convenience store; boat rentals; courtesy dock



COME AND PLAY



																		_
 Facility available at the park Accessible facilities available Facility at the park/equipment checkout for free Equipment available for a fee 	Hiking/biking trails	CC ski trails	Horse Trail	Disc Golf	Basketball	Soccer	Softball	Volleyball	Horseshoes	Paddleboarding	Snowshoes	Snowmobiling	Trapshooting/rifle range	Archery Range/Trail	Swimming	Canoeing	Kayaking	Bird Watching
Adams Homestead																		
Angostura				٠				٠	٠	•						•		
Bear Butte																		
Beaver Creek																		
Big Sioux				٠				٠	٠		٠							
Big Stone Island																		
Burke Lake																		
Buryanek									٠									
Chief White Crane					٠			٠	٠	•+						•+	•+	
Custer	+									•	٠							•
Farm Island	■+				٠			٠		٠	٠					٠	•	
Fisher Grove																		
Fort Sisseton											٠					٠	•	
Good Earth											٠							
Hartford Beach				٠				٠	٠									
Indian Creek								٠	٠	•						٠	•	
LaFramboise Island																		•
Lake Alvin																		
Lake Cochrane					٠	٠		٠	٠									
Lake Herman				٠					٠	٠	٠					٠	•	
Lake Hiddenwood								٠	٠									
Lake Louise				٠	٠		٠	٠	٠								•	
Lake Poinsett				٠	٠			٠	٠			•			-			
Lake Thompson					٠			٠	٠						•			•
Lake Vermillion	•				٠			٠	٠	•					-	•	•	
Lewis & Clark				٠		•		٠	٠	•+					-	•+	•+	•
Little Moreau							•											
Mickelson Trail		•									٠							

Many activities await you at each of South Dakota's state parks. To aid your play, parks have games you can check out for free, including croquet, bocce ball, badminton or fishing gear and tackle. Contact the park to see what is available. All equipment is available on a firstcome, first served basis at the park entrance booth. Many of these opportunities have been provided in collaboration with the South Dakota Department of Health.

 Facility available at the park Accessible facilities available Facility at the park/equipment checkout for free Equipment available for a fee 	Hiking/biking trails	CC ski trails	Horse Trail	Disc Golf	Basketball	Soccer	Softball	Volleyball	Horseshoes	Paddleboarding	Snowshoes	Snowmobiling	Trapshooting/rifle range	Archery Range/Trail	Swimming	Canoeing	Kayaking	Bird Watching
Mina Lake								٠	٠								•	•
Newton Hills	■+				٠			٠	٠		٠							•
North Point								٠	٠								•+	
Oahe Downstream	■+	•		٠				٠	٠									•
Oakwood Lakes				٠	٠			٠	٠	٠	٠					٠	•	•
Palisades								٠										٠
Pease Creek																		
Pelican Lake		•			٠	٠			٠			•						•
Pickerel Lake					٠			٠	٠	٠						٠	•	•
Pierson Ranch				٠	٠	٠	٠	٠	٠	•+						•+	•+	•
Randall Creek				٠	٠			٠	٠									•
Revheim Bay																		
Richmond Lake				٠				٠	٠		٠						•	•
Rocky Point								٠	•									
Roughlock Falls											٠							•
Roy Lake				٠	٠			٠	٠	•						٠	•	
Sandy Shore									٠									
Shadehill								٠	•									
Sheps Canyon										٠						٠	•	
Sica Hollow																		
Snake Creek					٠			٠	•									
Spirit Mound																		
Springfield																		
Union Grove																		
Walker's Point																		
West Bend																		
West Whitlock										•	٠					•		

YEAR-ROUND FUN>>>

Whether the sun is shining, leaves are turning or snow is falling, the South Dakota state parks are your source for fun activities year-round.

Fall and Winter Camping

The end of summer does not mean the end of camping. Parks accept reservations and electricity stays on year-round. You can keep warm inside your camper between outings. Camping cabins and the group lodges also allow you to enjoy any season in comfort. Comfort stations close when the weather gets cold, so contact the park to find out what facilities are available.

Off-Roading

Two state parks feature designated off-highway vehicle areas. Contact park offices at Oahe Downstream or Indian Creek Recreation Areas for more information.

Park Programs and Events

Programs and events in the state parks continue year-round. In the fall, many parks host fall foliage hikes, autumn celebrations, Halloween gatherings and more, including the annual Mickelson Trail Trek and Custer State Park's Buffalo Roundup. Winter brings snow hikes and holiday celebrations, such as eagle viewing hikes at Oahe

SNOWMOBILING IN SOUTH DAKOTA

Snowmobile trails are open December 15 to March 31. Learn more *gfp.sd.gov/snowmobiling*

Black Hills Snowmobile Trails

SNOWSHOEING

Downstream and the Frontier Christmas at Fort Sisseton. View the events calendar at gfp.sd.gov for happenings in your area.

Cross-Country Skiing

Twelve state parks feature cross-country ski trails. And nothing tops off an exhilarating winter outing like relaxing by the fire in a warming shelter.

Snowmobiling

South Dakota is a snowmobiler's delight, featuring more than 1,500 miles of trails each year. Several trails are found in the eastern part of the state, and the Black Hills trail system is one of the most popular in the nation among avid riders. Snowshoeing allows you to explore a world not seen by warm-weather hikers. Several South Dakota state parks offer snowshoe checkout to help get you started.

- Big Sioux Recreation Area
- Custer State Park
- Farm Island Recreation Area
- Fort Sisseton Historic State Park
- George S. Mickelson Trail
- Indian Creek Recreation Area
- Lake Herman State Park
- Newton Hills State Park
- Oakwood Lakes State Park
- Richmond Lake Recreation Area
- West Whitlock Recreation Area



SOUTH DAKOTA STATE PARK SYSTEM>>>>





SOUTH DAKOTA GAME, FISH AND PARKS



GFP.SD.GOV

EACH YEAR, PARKS ACROSS THE STATE HIRE SEASONAL EMPLOYEES, VOLUNTEERS AND INTERNS TO HELP PROVIDE A POSITIVE EXPERIENCE FOR OUR GUESTS. HERE IS YOUR OPPORTUNITY TO WORK IN THE NATURAL BEAUTY OF YOUR FAVORITE STATE PARK. APPLY TODAY!